
Holy Cross Church.

beaufult, livewin rial all flections, lote Steps Barn on the right, and further along on the left, Woodhouse Barn.

When Steps Lane meets the main road proceed for about twenty five yards when Steps Lane meets the main road proceed for about twenty five yards and look out for the path rowards Minchinhampton Golf Club. This is a clearly the dilection of the path rowards Minchinhampton Golf Club. This is a clearly based land cosses a number of stones tradeled. Follow the public path Past five feels, this has a steep doply. Proceed left along the main road up towards the cutes to Nom's Tump, Exit the golf course owards the cultiplouses. The fields and then the pell of price ourse to Nom's Tump, Exit the golf course owards the stile sand clop down of the course to Nom's Tump. Exit the golf course or so snothers section of the course to Nom's Tump. Exit the golf course or to so and the sing to would be so the still course to Nom's Tump. The course to Nom's Tump is and follow the waymarks across anothers section of the Cross Inn but look out for Old Hill [29-33) on the right.

Descend the High Street and look out for the lane on the right hat takes you to the order of the course of the right bat takes you to do the Avening the High Street returning to a doll Avening will building (37), Proceed down the High Street returning to a bloy Cross Church.


Leaving Holy Cross Church (1), cross the bridge over the brook and at the main road cross over to Recroty, clans, of the charles followers to sold cross overs or decroty, clans, or the charles walk through Gatcombe Park with into Steps Lane and enjoy this section of the walk through Gatcombe Park with be equitful views in all directions. Note Steps Barn on the right, and further along the left Wondriere Barn











attack from the east. I'lle block would have been placed in the road as an antilank measure.
Walking further up the lane you will see a World War 2 pillbox (28), again part
walking further up the lane you will see a World War 2 pillbox (28), again part
left and climb the wooden stille immediately mat to the track. Follow the welleft eff climb the wooden stille immediately mat to the track. Follow the wellclimb the stone stille into a field on the left. Follow the edge of the field past a
momber of also bushes; these usually have a good orop of berries sech autumn
to from a context stone stille that the left. Follow the edge of the field past a
momber of also bushes; these usually have a good orop of berries sech autumn
to from a conders stone and the stilled basis. The past, which is an other stone stille that the wood of the part. The past, which can be made a follow to to day to the deads. At the stream,
which can be muddy after heavy rain, drops down to Nags Heads. At the stream,

Roger Lindley (My Favourite Walk Competition winner 2008)
My Favouritie Walk Screeney, solitude & history, a bit of veerything!
My Favourie Walk Screeney, solitude & history, a bit of veerything!
A walk of approximately 2 milles (.3.km), along quiet lanes and paths. Boots
advised in wet weather.
Inn), After passing the last cottage look out for a large concrete cylinder on the
inght hand side of the road. This is a remnant of the Bitsol Outer Defence Line
Constructed during the Second World Wart to protect the city and port from land
attack from the east. The block would have been placed in the road as an antisinck measure.



NALK 5 (one hour)

stile' Pass through the stile and then cross the field diagonally to meet Star Lane. Proceed down the lane to the Cross Inn (24) at the top of Avening High Street. Proceed down the High Street and return to the Holy Cross Church. Turn right at Roundabout Lane and look out for the waymarks by a squeeze

Lane so called because of the roundabout of trees on the right in the middle of Leave Star farm on your right until you reach a 'cross roads' of the lane and track. Until left along the track towards Nags Head and after k mile look out for a Turn left along the track towards Nags Head and you meet Roundabout to the properties of the left of the stage of the left of the stage of the land of the left of the stage of the land of t

marked by the deep depression and line of trees.

The tail rises up the field to a stone stile at the top of Tetbury Hill. Proceed up
Tetbury Hill a short way, and then cross the road opposite the TV mast and look
for a bridleway post. Follow this bridleway directly to Linton Barn, through two
gates, to meet the road. Here, turn left and walk towards fast Fam (43).

Barnes the moset the road. Here, turn left and walk towards fast Fam (43).

track for about 20 yards towards a private garage. Turn right in front of the garage and look for the waymarked stille into a field (this tends to become overgrown). Once in the field follow the path whitel is the old Park Horse Till (13) clearly Inn Lane. As New Inn Lane Joins Point Road, bear right then immediately left up a Leave Holy Cross Church (1), proceed past the school (40) turning right into New

## WALK 4 (one and a half hours)







Avening and Woodstock. Pause for a while before descending too far and enjoy views of Gatcombe Park to the left, Avening village ahead and Avening Park to Cross the track and turn right to join the bridleway leading all the way down to

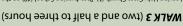
Here, turn right and right again at Ruggers Green Wood and Oldfield Wood on the left until you reach a track – The old kering to Dailsworth Boad. Throughout the grind this area has many varieties of wild flowers, including Bluebells in the woods, and Cowellps and Plimroses on the banks. From the pond, the path passes through lovely countryside with a mixture of open farmland and coverts until it reaches Shiptons Grave Lane.

rked gates and by Ledgemore Pond on the left.

The path then follows the boundary of the field passing through a number of

the stile, pass through a gate and take the left hand waymark following the lower edge of the field. here take the left hand fork towards a cottage at the end of the track. Iran

Leaving Holy Cross Church (1), Pass Avening School (40) on the right then right again up New Inn Lane, Just past The Memorial Hall (39).
Proceed up New Inn Lane and fork right into Point Road and further up the hill, Rowards Church Farm (11).
After about 8 of a mile the lane bears to the right by some farm buildings, but here take the left hand fork towards the right bad of the right.









Leaving Holy Cross Church (1), Pass Avening School (40) on the RHS then right WALK 1 (Forty-Five minutes)

introduction to Avening and Its history. We welcome suggestions for new walks, and they should be sent to the Parish Clerk with as much detail as possible. The timings are approximate and depend on how quickly you walk/blease respect fimings are approximate and repend on how quickly you walk/blease respect timings. We hope that residents and visitors will find the walks interesting and be a helpfu[

footpath along the edge of the field crossing a waymarked stile, down a steep bank (known locally as the Monkey bank (known locally as the Monkey bank street bread to be a Monkey Puzzle three three) until you join the lane? Turn leif and follow the lane (West End) all the way back to the village and Holy Cross Church.

Alternatively, at Heron's Mead take the path across the field – see walk 1.

valley. Just where the path climbs out of the valley, bause for a while, look back, and be shown to a base of the base have on the best views of Avening with Castcombe Park on the left. The shark on the fight. The first proximate have considered to the the first proximate the proximate the proximate of the prox

passing Pike House Mews (41). Turn Left opposite the Jodl Rectory (2) into Woodstock Lane. At the top of Turn Left opposite the right fonk up to the waymark post and here take the left bridleway and proceed all the way up the path part of which is a steep

Leaving Holy Cross Church (1), cross the bridge over the brook and turn left

Mead; here take the signposfed path across the fields to the Poolhay (9) and then onto the churchyard.
Follow the path back to Avening School. At the farm buildings, turn right into West End and follow the lane to Heron's Pffer about 2000 bank on the Molious with a first ordinary April 2000 bank on the Molious at the tot offer and a first ordinary and the field.

The first offer and the field of the first offer and the first offer and the field.

to the right, with the former Avening Football Field on the LHS. At the Pollow the path with the former Avening Football Field on the LHS. At the mext stile, turn right along the birdle path but pause for a while and admire they view across Castcombe Park (48), with a rare view of Castcombe House (49), Cotswold stone straddle stile (it's easy to miss as it's under some trees slightly Follow the path up the hill with Avening Park on the right reaching a traditional

After about 25 yes turn left to the footpath through a five bar gate opposite
Church Farm Barms.

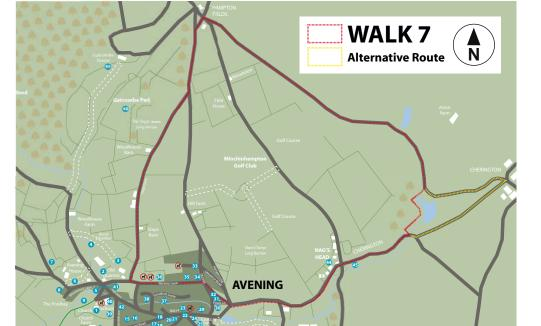
up New Inn Lane just past the memorial Hall (39). Take the right fork into Point Road (15-19), to Church Farm (11).

**NALK 2** (one hour)

This collection of walks has been collated and updated by Tony Slater, from material indignally compiled in 1990 by the Avening doctery as part of the celebrations for the goldin anniversary of the consecration of Nerening Church. Additional walks have been added following a competition organised by the Parish Council.

### INTRODUCTION





#### WALK 7 (one and a half hours)



Tony Slater
This is an easy walk, mainly around quiet lanes, but it takes you through some magnificent countryside.
Start at the playing field (36) in Rectory Lane (34-39), and from the left hand gate proceed across the field to the top left corner. Go along the wooded path and enter Steps Lane. Follow this to the top and join the main road, turning left, then right and right again to Hampton Fields. Go through the hamlet and down the lane through the two golf courses. You will drop down through a wooded area and on the left is a small lake at an entrance to Aston Farm. You may be lucky to see the resident Heron, and maybe even a Kingfisher.
Further along the valley, past some large Willows on the right (originally planted to provide new bats for Avening & Cherington cricket team) there are two stiles. The rounded iron one on the left takes you to the top of Cherington (and is a favourite of ours for taking family portraits), while the right' takes you through the woods close to the lake. Along this path, take a left turn and drop down to the weir, cross the stepping stones and join the lane (right) towards Nags Head (44-45) and Avening.

\*An alternative route keeping to the lanes, takes you above the lake, across the stream (you can turn right here and go around the lake edge to avoid the hill) and up a steep hill into Cherington. Double back right at the junction, and follow hill down through the woods to re-join the route above. Through late January and February, the woods surrounding the lake provide a stunning display of

#### ACKNOWLEDGEMENTS



Photographs supplied by Kay Adkins 07092 307416 http://kayadkins.longf Tony Slater 0779 3669930 v.cornish-holidaycottage.co.ul

All photographs copyright protected
This publication copyright Avening Parish Council and cannot be reproduced or copied in any medium without written permission.

# WALKS





